PERIODICUM BIOLOGORUM VOL. 111, No 4, 505–514, 2009

UDC 57:61 CODEN PDBIAD ISSN 0031-5362

Regeneration of burned stands of pubescent oak (*Quercus pubescens* Willd.) and holm oak (*Quercus ilex* L.) in the Zadar area

ŽELJKO ŠPANJOL¹ DAMIR BARČIĆ¹ ROMAN ROSAVEC¹ NERA MARKOVIĆ1 MISLAV MARŠIĆ² IVO GALIĆ³

¹Department of Ecology and Silviculture Faculty of Forestry, University of Zagreb Svetošimunska 25 HR-10000 Zagreb, Croatia

²Forest office Zadar »Hrvatske šume« d.o.o. V. Maštrovića 14 HR-23000 Zadar, Croatia

³Department of Mining Engineering and Geotechnics Faculty of Mining, Geology and Petroleum Engineering, University of Zagreb Pierottijeva 6, 10000 Zagreb, Croatia

Correspondence:

Żeljko Śpanjol Department of Ecology and Silviculture Faculty of Forestry, University of Zagreb Svetošimunska 25 HR-10000 Zagreb, Croatia E-mail: spanjol@sumfak.hr

Key words: succession, forest fire, climatozonal vegetation, karst.

Received July 17, 2009.

Abstract

Background and Purpose: Pubescent oak (Quercus pubescens Willd.) and holm oak (Quercus ilex L.) are climatozonal species in the area of Zadar, where the communities formed by these two species have an ecological-protective role. The aim of this research is to address the problem of the disturbed stability of these stands and the possibility of their post-fire regeneration.

Materials and Methods: Research was undertaken in burned and unburned areas of the Zadar Forest Office. This included pubescent oak coppices, scrub, thickets, maquis and garrigue. The relevés were made according to the plant sociology method (Braun-Blanquet 1964, Dierschke 1994). Pedological research involved taking composite samples of the humus-accumulative horizon. Chemical soil analyses were performed according to the standard methods.

Results: The number of pubescent oak individuals was about 2.5 times higher in burned areas compared to unburned ones. This was in contrast to holm oak, which showed poorer occurrence in burned areas in relation to unburned ones. The average number of all trees and shrubs in degraded forms of pubescent oak was 11.567 per hectare, whereas in degraded forms of holm oak forest this number was more than twice as high and amounted to 2.550 individuals per hectare.

Conclusions: Forest fires are an important cause of soil degradation. Burned areas are subject to erosion, the disappearance of or a decrease in soil biological activity, and extreme ecological effects. In order to mitigate the problem, certain prescribed post-fire recovery methods should be urgently applied.

INTRODUCTION

Regeneration of vegetation is an exceptionally important natural process in areas frequently struck by forest fires. One such area is the sub-Mediterranean and eu-Mediterranean vegetation zone, which includes the Zadar area. The effect of forest fires on vegetation is linked with their intensity and frequency at a given site. Intensive and frequent fires weaken the sprouting vigour of vegetation, impoverish the soil and increase the risk of erosion. Vegetation regeneration in the Mediterranean climate is a particular problem (1). Dry periods lasting for up to three months, combined with a shortage of humidity in the soil, impede the growth of young plants. Later, the main climatozonal

species, the holm oak and the pubescent oak, are prevented from development by faster-growing and more aggressive species. This problem is more distinct in the eu-Mediterranean vegetation zone. One of the objectives of silvicultural activities in Mediterranean forests is to preserve the vegetation and curb devastation. However, the transition, i.e. the already exceptionally slow process of progressive succession, is additionally delayed by forest fires. This paper deals with the status of holm oak and pubescent oak stands and discusses the possibility of regeneration in the study area. Regeneration is aimed at directing the development of a stand from degraded forms (maquis, garrigue, scrub and thicket) towards a coppice forest. One of the reasons is favouring less flammable forested ecosystems over grassland and shrubland (2). The decisive role in the regeneration process is played by the condition of vegetation after a forest fire. The degree of vegetation damage also dictates recovery activities. Recovery treatments have a primarily ecological role (3). The commercial role of a stand is not the most important factor despite the fact that regeneration costs (planting, sowing or resurrection felling) are considered limiting factors in post-fire regeneration activities.

MATERIALS AND METHODS

Geographically, the most important parts of Zadar County are the low-lying Ravni Kotari and the Zadar-Biograd coastal area. The numerous islands of the Zadar-Biograd archipelago are situated off the coast (11 larger islands and over 200 islets). Karst uplands and the plateaus of Bukovica and Zagora are situated between the Velebit and Dinara mountains and the low-lying Ravni Kotari. The Velebit massif clearly separates the Zadar area from Lika and the continental part of Croatia. Zadar is the largest town and the most important centre. Historically known as Idassa and Jadera, it is one of the oldest towns on the Adriatic coast (5).



Figure 1. Geographical position of the Zadar area (3).

Vegetation features

According to Trinajstić (6), Zadar County is part of the Mediterranean region, i.e. the Mediterranean littoral vegetation belt. Its coastal part belongs to the eu-Mediterranean vegetation zone, while the part closer to Velebit belongs to the sub-Mediterranean vegetation zone. The contact belt of the eu-Mediterranean and sub-Mediterranean zones extends in a relatively wide area from the Zadar coast towards Nin and Bokanjačko Blato, where it turns into pubescent oak stands along the Miljašić ditch. Forests of holm oak and pubescent oak in the Zadar area usually occur in different degradation forms.

Phytocoenological research indicates the following forest phytocoenoses in the Zadar area:

Class:	Quercetea ilicis BrBl. 1947
Order:	<i>Quercetalia ilicis</i> BrBl. (1931) 1936
Alliance:	~
Ass:	<i>Querco ilicis-pinetum halepensis</i> Loisel 1971
	<i>Quercion ilicis</i> BrBl. (1931) 1936
Ass:	Fraxino orni-Quercetum ilicis H-ić 1956/1958
A88.	Traxino omi-Querceium tucis 11-10 1950/1958
Class:	Querco-fagetea BrBl. Et Vlieger 1937
Order:	Quercetalia pubescentis BrBl (1931) 1932
Alliance:	Ostryo-Carpinion orientalis Ht. (1954) 1958
Ass:	Querco-Carpinetum orientalis H-ić 1939
Subass:	Phillyrea media
Class:	Brachypodio-chrysopogonetea
Order:	Scorzonero-chrysopogonetalia
Alliance:	Chrysopogoni-satureion
Ass:	Stipo-salvietum officinalis H-ić (1956) 1958
Ass:	Koelerio-festucetum illyricae Trinajstić 1992
Ass:	Rhamno-paliuretum Trinajstić 1996
Subass:	Juniperus oxycedrus
Alliance:	Scorzonerion-villosae
Ass:	Danthonio-scorzoneretum Ht et H-ić
	(1956) 1958
Class:	Brachypodio-chrysopogonetea
Order:	Cymbopogo-brachypodietalia
Alliance:	Cymbopogo-brachypodion ramosi H-ić
Class:	Thlaspietea rotundifolii
Order:	Thlaspietalia rotundifolii
	1 0
Alliance:	
Ass:	Drypetum jacquinianae H–ić 1934

Vegetation relevés were made in each plot depending on the homogeneity of the stands in the plots over an area of 2×2 to 20×20 m (4 to 400 m^2) using the plant sociology methodology (7, 8). Plant nomenclature was carried out according to Nikolić (9, 10, 11).

Climatic features

According to Koppen's classification, the climate of the wider Zadar area is classified as the Csa climate type. This is the basic climate type of Mediterranean coasts, and is marked by mild and rainy winters (the mean monthly air temperature of the coldest month is between -3 °C and 18°C) and dry and hot summers (the mean monthly air temperature of the warmest month exceeds 22 °C), with at least three times more precipitation in the rainiest winter month than in the driest month. Rainfall in the driest month is less than 40 mm.

Pedological features

The main geological structure of the area consists of limestone, created during its geological evolution from the Cretaceous to the Holocene.

As part of the pedological research, composite samples of the humus-accumulative horizon formed from 5 individual samples were taken along the diagonals of the sample plot. After the samples had been dried and fragmented into small pieces, the soil was chemically analysed according to the standard methods:

- soil reaction in water suspension and M-KCl was determined poteniometrically on a HACH EC 30 pH-meter (HRN ISO 10390:2005);
- 2 total carbonates were determined using the Scheibler method by means of a calcimeter (HRN ISO 10693:2004);
- 3 the humus content was determined following the Tjurin method (the bichromatic method);

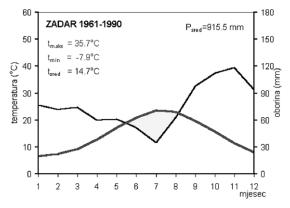


Figure 2. Climatodiagram for the Zadar.

- 4 The total nitrogen content was determined by means of the Leco CNS 2000 elementary analyser (HRN ISO13878:2004);
- ⁵ The content of physiologically active phosphorus and potassium was determined with the A1 method. The phosphorus content was read from a PE Lambda 1A UV/VIS spectrophotometer. The potassium content was read directly from the filtrates on the Eppendorf flame photometer.

According to the Forest Management Plan (12), the following soil types are present in the Zadar area:

terra rosa – typical, shallow or medium deep;

brown soil on limestone (calcocambisol) – typical, shallow, medium deep;

rendzina on marl and marly soft limestone - shallow;

TABLE 1

Survey of sample plots (according to sample mark and status, management class and plot position).

Sample plot mark	Management class	0 1		Sample status	Sample plot coord nates		
1P	Coppice of pubescent oak	Škabrnja	37 a	Burned 1994	5534235	4878405	
1K	Coppice of pubescent oak	Škabrnja	35 a	Unburned plot	5533998	4878872	
2P	Coppice of pubescent oak	Nin-Kožino	19	Burned 1998	5519883	4894249	
2K	Coppice of pubescent oak	Nin-Kožino	18	Unburned plot	5519810	4894374	
3P	Coppice of pubescent oak	Lovinac	Private	Burned 2003	5529898	4899882	
3K	Coppice of pubescent oak	Lovinac	Private	Unburned plot	5529855	4899888	
4P	Šcrub	Musapstan	9a	Burned 2003	5521552	4890297	
4K	Šcrub	Musapstan	9a	Unburned plot	5521735	4890446	
5P	Thicket	Ražanac Vrsi	38	Burned 2000	5523445	4899311	
5K	Thicket	Ražanac Vrsi	37	Unburned plot	5523474	4899299	
6P	Maquis	Vrana	Non-managed	Burned 2003	5545005	4865716	
6K	Maquis	Vrana	Non-managed	Unburned plot	5544979	4865742	
7P	Garrigue	Vrana	Non-managed	Burned 1998	5545422	4866075	
7K	Garrigue	Vrana	Non-managed	Unburned plot	5545475	4866025	
8P	Garrigue	Vrana	Non-managed	Burned 2004	5544288	4867058	
8K	Garrigue	Vrana	Non-managed	Unburned plot	5544462	4866816	

Presl	G	Т
Arthenatherum elatius (L.) J. et K.		I
Anthyllis rubicunda Wender. ex Steud		I
Anthoxanthum odoratum L.		+
Αίτα caryophyllea L.		Т
Smilax aspera L.		T
Ruscus aculeatus L.		I
Rubus dalmaticus Tratt.		I
Rhamnus rupestris Scop.		I
Rhamnus intermedia Steud. et. Hohst.		I
Rhamnus alaternus L.		
Quercus pubescens Willd.		I
Quercus ilex L.		2m
Quercus сегтія L.		
.lliV simrotilsbgyms sury ${ m T}$		I
Pistacia terebinthus L.		I
Pistacia lentiscus L.	~	I
Phillyrea media L.	SHRUB LAYER	I
Paliurus spina-christi Mill.	B L∕	I
. Osyris alba L	IRU	I
Ostrya carpinifolia Scop.	SI	Т
notiA szəlqmi stəsino.I		2a
Juniperus oxycedrus L.		Т
Fraxinus ornus L.		Т
Егіса агрогеа L.		+
Crataegus monogyna Jacq.		Т
Coronilla emeroides Boiss. et. Spr.		Т
Clematis flammula L.		I
Cistus villosus L.		Т
Cistus salvifolius L.		I
Cistus incanus L.		2a

Carpinus orientalis Mill.

Asparagus acutifolius L.

Quercus pubescens Willd.

Arbutus unedo L.

Quercus cerris L.

Fraxinus ornus L.

Сагех flacca Schreb.

stex caryophyllea Latourt.

Carex caryophyllea Latourr.		-	- I	1	1	- I	1	1	1	- I	1	1	
Campanula rapunculus L.		ч	T	T	I	T	T	Т	I	I	Т	Т	
Bromus erectus Huds.	~	+	T	T	Ι	T	T	Т	Ι	-	-		
Brachypodium pinnatum (L.) P. Beau	GROUND VEGETATION LAYER	-	T	T	Ι	2	+	Т	Ι	T	T	2m	
Bidens tripartita L.	NL	Т	T	T	Ι	T	T	Т	+	T	T	T	
Betonica serotina Host	TIO	Т	Т	T	Ι	Т	2m	Т	Ι	T	Т	Т	
Avena pratensis L.	ETA	2m	Т	T	I	Т	1	Т	I	T	Т	Т	
.lliM sudls sulsbodqsA	VEG	+	+	+	I	T	Т	+	ı	ч	Т	T	
Asparagus officinalis L.	QN	Т	Т	T	I	Т	Т	Т	I	T	Т	Т	
Asparagus acutifolius L.	SOU	Т	+	T	I	T	Т	Т	I	I	Т	+	
Presl	GF I	Т	Т	3	4	Т	Т	4	2b	2b	2a	T	
Arrhenatherum elatius (L.) J. et K.		Т	T	T	I	T	Т	Т	+	I	Т	T	
Anthyllis rubicunda Wender. ex Steud		Т	T	+	+	T	Т	Т	I	I	Т	T	
Anthoxanthum odoratum L.		+	T	T	I	T	Т	Т	I	I	Т	T	
Αίτα caryophyllea L.		Т	Т	T	I	Т	Т	Т	I	T	+	+	
Smilax aspera L.		Т	T	T	I	T	2m	Т	I	I	Т	Т	
Ruscus aculeatus L.		Т	T	T	Ι	2a	1	Т	Ι	+	T	Т	
Rubus dalmaticus Tratt.		I	I	I	I	T	T	Т	I	I	Т	+	
Rhamnus rupestris Scop.		I	I	I	I	T	T	Т	I	I	Т	T	
Rhamnus intermedia Steud. et. Hohst		I	I	I	I	T	T	Т	I	I	Т	T	200
Rhamnus alaternus L.		Т	Т	T	2a	Т	Т	3	4	2a	3	T	
Quercus pubescens Willd.		I	I	I	I	T	T	Т	I	I	Т	3	4
Quercus ilex L.		2m	+	I	I	1	T	Т	I	I	Т	T	
Quercus cerris L.			Т	T	I	Т	Т	Т	I	T	Т	Т	
Pyrus amygdaliformis Vill.		I	I	I	I	T	T	1	I	I	Т	T	
Pistacia terebinthus L.		Т	I	I	I	T	T	Т	I	T	T		+
Pistacia lentiscus L.	~	I	I	+	2a	T	T	2a	2a	I	Т		-
Phillyrea media L.	AYEI	I	I	I	I	T	T	Т	2a	I	Т	T	
Paliurus spina-christi Mill.	SHRUB LAYER	I	I	I	I	T	T	Т	I	+	2b	T	
Osyris alba L.	HRU	I	I	I	I	T	T	Т	+	I	Т	T	
Ostrya carpinifolia Scop.	SI	Т	I	I	I	T	T	Т	I	T	T	T	
Lonicera implexa Aiton		2a	2a	I	I	T	T	Т	2b	I	3	T	-
Juniperus oxycedrus L.		I	+	I	I	+	1	Т	I	I	T	T	
Fraxinus ornus L.		I	I	I	I	2m	2b	Т	I	I	Т	T	
Егіса агрогеа L.		+	I	I	I		T	Т	I	I	T	T	
Crataegus monogyna Jacq.		Т	T	T	I	T	Т	Т	I	I	+	T	
Coronilla emeroides Boiss. et. Spr.		Т	Т	Т	Ι	1	Т	Т	Ι	Т	Т	Т	
Clematis flammula L.		Т	T	T	I	Т	Т	Т	I	2a	T	5	
Cistus villosus L.		Т	I	T	I	I	Т	Т		I	Т	T	
Cistus salvifolius L.		Т	I	I	I	I	T	Т	I	I	Т	T	-

2a

1

1

2a

 \mathcal{C}

2b

Т

I

T.

1 1 1 Т

T

2b

T

TREE LAYER

2m

- +

2m

I.

Т

T. Т 1 Т Т

Phytocoenological releves.

TABLE 2

T.

L T 2m Т

1 2m L 1

I T. L 2m +

1

1 L L. I

____ 2a L T T 1 1 2a T 1 1

> ~ I I

1 L.

T

I

T

1 1

T. 2m 2b

23

2a

2m

2m

2a

Т

Т Т T.

1 1 1

T

T I

2a 2a

Т T

1 1

1

Т T.

2a 2a

nel muterirevih muisedT			+	1	1	1	1	1	1	1	1	1	1	1	1		
Teucrium polium L.			÷	· ·				+					I	2M	+	_	1
Tanacetum cinerariifolium (Vis.) Schultz-bip.						+	1		I	1	1			- 2			2M
Tamus communis L.																	- 2]
Stipa pennata L.						1	R	1	1	1	1			1			
Silene vulgaris (Mch.) Garcke					1	1	1	1	1	-				1			
Silene viridiflora L.			+	X		1	1	1	1	+	_			1			
Sesleria autumnalis (Scop.) F.W. Schultz.			Ţ	2N.	_									Ţ			- I
Schoenus nigricans L.		-	2M	I	2A	I	I	I	I	I	I	I	I	2M	+		2M
Salvia officinalis L.						-					1	 					
Reichardia picroides (L.) Roth.						1	1	1	1	_	_	_		(4.)	+		- 3
Quercus pubescens Willd.			_			1	1		1					1			
Роlуgala comosa Schkuhr																	. М
Plantago holosteum Scop.							1		-	+	+						- 2M
.nsT isnoszug mulsgodninO			+	1	1	-	-	1	1	1			1	1			
Onosma javorkae Simonk.	GROUND VEGETATION LAYER			1		I	I	1	1	1	1	1	1	+	1		
Micromeria juliana (L.) Benth. ex Rchb.	NL		I	I	I	I	I	I	I	I		I	I		I	2M	
Marrubium incanum Desr.	TIO	1	I	T	I	I	Ι	I	I	+	I	I	I	I	I	- 2	
Lotus corniculatus L.	ETA	-	-	Т	I	I	I	1	I	I	I	Т	T	I	Т	T	I
Linum tommasinii Rchb.	/EG	Т	I	+	T	I	I	Ι	I	I	I	Т	T	I	Т	Т	1
Koeleria splendens C.Presl.	Ĩ,	2M	T	Т	T	I	I	I	T	I	T	Т	T	I	Т	Т	T
Knautia purpurea (Vill.) borbás	UD0	Т	T	Т	+	1	T	+	+	T	T	Т	T	I	Т	Т	T
Hippocrepis comosa L.	GR	Т	+	T	+	2M	I	-	+	2M	2M	I	T	I	I	Т	I
Hieracium pilosella L.		-	I	T	I	I	Ι	Ι	I	Ι	I	I	T	I	I	Т	I
Hieracium bauhinii Schult.		-	T	+	I	I	I	I	+	I	I	T	T	I	T	Т	I
Hhelichrysum italicum (Roth.) Mill. corr. Guss.		I.	I	I	I	I	I	I	I	I	I	-	I	I	+	2M	I
Hhelianthemum nitidum Clem.		Т	I	T	I	I	I	+	+	I	I	I	T	2A	1	2M	2M
Ggeranium nodozum L.		Т	I	-	I	I	Ι	+	Г	Ι	I	I	T	I	I	Т	I
Ggalium lucidum All.		+	I	T	I	I	I	I	I	+	+	+	+	+	I	2M	+
Ffraxinus ornus L.		Т	+	T	I		1	I	I	I	I	T	T	Ι	T	T	T
Ffilipendula vulgaris Moench		I	Ι	I	Ι	2M	-	+	I			I	I	Ι	I	I	Ι
Eeuphorbia spinosa L.				+	+		1	1	-	2.A	2A	1	1		1		
Eeryngium amethystinum L.			+			1	1	- 7	+	1	1			1			
Ddorycnium hirsutum (L.) Ser.				7	1	1	1	2M		- 7				1			
Ddorycnium herbaceum Vill.				+ 2N	+	1	1	-	_	- 21	_			1			
Ddianthus sylvester Wulf.			F	F	L	I		I	+				L	I			
Ddianthus integer Vis.			1	1	1	1		1	1				1	1		+	
Cconvolvulus elegantissimus Mill.			I	I	+	I	1	+	I	1	1	I	I	I	I		
Celematis viticella L.		I	+	+	+	I	I	I	I	I	I	I	I	I	I	I	
Cclematis riticella L.		I	I	I	I	-	I	I	I	I	I	I	I	I	I	I	
Centaurea angustifolia L. Celemaris firmmula I		2M	I	T	T	I	I	I	I	I	I	I	T	I	I	I	I
		IP	lK	2P	2K	3P	3K	4P	4K	5P	5K	6P	6K	7P	Ж	8P	8K
Carex nitida Host													-				

Viola hirta L.

Trifolium campestre Schreb.

Trifolium angustifolium L.

Thymus pulegioideS L.

Thesium divaricatum Jan

2M 2M

I I I 🕰

I

I=I=I=I

Т

I I.

1 1

Т

Т

+

К

+

1 1

T

509

lithosol on limestone;

colluvium – carbonate, medium skeletal;

mollic leptosol on limestone (calcimelanosol);

syrosem (regosol) – silicate-carbonate, shallow, medium or strongly skeletal.

RESEARCH RESULTS

Research was carried out in the area of Zadar Forest Office. Sample plots were set up in burned and unburned areas. Coppices of pubescent oak, scrub, thicket, maquis and garrigue were investigated. An overview of the sample plots by mark, management class, management unit, compartment/sub-compartment, sample status and sample plot co-ordinates is given in Table 1. The occurrence of the species expressed by their number in a sample plot was registered. In addition, mechanical and chemical soil content was also pedologically investigated in the sample plots, and the development of climatozonal vegetation was monitored.

The sample plots were of varying dimensions ranging from 2×2 to 20×20 m (4 to 400 m²) depending on stand homogeneity.

According to Table 3, pubescent oak (*Quercus pubescens*) occurs in all the sample plots, except for sample plot 3K. The reason may be that the area in which the plot was established is privately owned and that pubescent oak may have been intentionally removed from the area. Another reason may be that there is a well-developed shrub layer, which may have limited the necessary light available to pubescent oak.

It should also be stressed that the number of pubescent oak individuals is about 2.5 times higher in the plots established in burned areas than in the plots established in unburned areas. As far as the abundance of a particular species in sample plots set up in the scrub is concerned, an interesting result was obtained in the sample plot established in a burned area (Table 4). This plot (4P) is completely dominated by pubescent oak, unlike the control plot in which some accompanying species were also recorded (*Phillyrea media* L., *Paliurus spina- christi* Mill., *Juniperus oxycedrus* L.), of which the dominant species was *Phillyrea media*. A similar situation was also observed in the thicket in sample plots 5P and 5K. These two degraded stages showed a smaller number of pubescent oak trees in burned areas in relation to unburned ones, which is not the case with pubescent oak coppices.

As for the degraded stages of holm oak (*Quercus ilex*), in all studied sample plots this tree species occurs with its accompaniments. There were fewer holm oaks in maquis and garrigue in burned areas than in unburned ones. In the control plots set up in garrigue, there was a smaller number of accompanying species, as opposed to the control plots in maquis, where the situation was the reverse.

According to Figures 3 and 4, the average number of trees and shrubs in the degraded forms of pubescent oak is 11.567, while in the degraded forms of holm oak forest the number is twice as high and amounts to 27.550 trees. The same results were obtained for minimal and maximal values. In the degraded forms of pubescent oak, the minimal value is 1.500, while for holm oak it is 16,800. The maximal value in the degraded forms of pubescent oak is 22.075, and for holm oak it is 56.400.

Overview of some indicators of pedophysiographic features. The results of pedological analyses show that differences in nitrogen percentages in the main (burned) plots and control plots are relatively large. In almost all burned (main) plots, the nitrogen percentage decreases in relation to the control plot.

TABLE 3

Number of trees and shrubs of autochthonous vegetation in burned and unburned plots in pubescent oak coppices (Quercus pubescens).

		Co	ppice of pubescent	oak		
Sample plot	1P	1K	2P	2K	3P	3K
			Number/ha			
Species						
Q. pubescens	13175	5050	16250	6500	5544	
Q. cerris		225				
F. ornus		225				2112
C. orientalis	5525	4650				
P. latifolia		50	875	525		
P. spina christi	425	75		100		
J. oxycedrus	2950	3600		150		88
E. arborea					11572	8360
R. aculeatus						4224
Σ	22075	13875	17125	7275	17116	14784

P = burned plot; K = control plot

TABLE 4

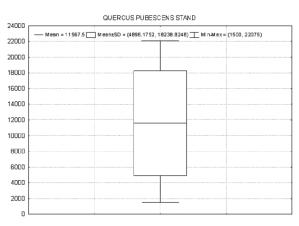
Number of trees and shrubs of autochthonous vegetation in burned and unburned plots in scrub, thicket, maquis and garrigues.

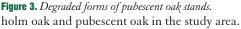
	SCI	RUB	THIC	CKET	MA	QUIS		GARF	RIGUE	
Sample plot	4P	4K	5P	5K	6P	6K	7P	7K	8P	8K
				Nun	nber/ha					
Species										
Q. pubescens	3375	4550	1475	2925						
Q. ilex					5775	9200	7200	14300	1350	5100
F. ornus							25			
C. orientalis										
P. latifolia		6300		25	4975	8000	11400	4100	7225	2100
P. spina christi		875		125					4250	
J. oxycedrus		325	25	3425		3200		2100		7300
E. arborea										
R. aculeatus										
A. unedo					4775	11200		500		
V. tinus					4650	24800				
P. lentiscus					4325		1750	4000	9200	2300
A. acutifolius							200			
Σ	3375	12050	1500	6500	24500	56400	20575	25000	22025	16800

DISCUSSION AND CONCLUSIONS

The problems of post-fire vegetation regeneration are numerous and diverse. These problems are common to many countries in which climatic conditions are conducive to the occurrence of open fires (13, 14). The basic problem is the destabilisation of ecological systems (15), followed by the loss of biological diversity (16). Desertification is also attributed to the effect of forest fires (17). In the past decade, Mediterranean countries have been faced with very important social and economic difficulties caused by severe post-fire changes in the landscape. 186 fires had burned 4.455.71 ha in the degraded stages of Indicator species in stands of autochthonous broadleaves include the following: in the coppice of pubescent oak, the A layer in the majority of the plots contains *Fraxinus ornus* L., *Quercus cerris* L. and *Quercus pubescens* Willd. The B layer contains *Carpinus orientalis* Mill., *Juniperus oxycedrus* L., *Quercus cerris* L., *Quercus pubescens* Willd. and *Erica arborea* L.

The B layer in the scrub includes *Phillyrea media* L. and *Quercus pubescens* Willd. The B layer in the thicket contains *Osyris alba* L. and *Quercus pubescens* Willd.








Figure 4. Degraded forms of holm oak stands.

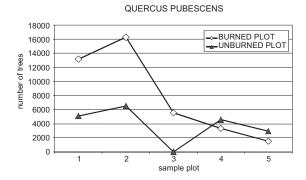


Figure 5. Number of pubescent oak trees in sample plots.

The A layer in the maquis includes *Quercus ilex* L., and the B layer contains *Arbutus unedo* L., *Cistus villosus* L., *Pistacia lentiscus* L. and, naturally, *Quercus ilex* L.

Indicator species for the garrigue are *Cistus villosus* L., *Phillyrea media* L., *Pistacia lentiscus* L. and *Quercus ilex* L. in the B layer.

If a holm oak forest is struck by a fire, a large number of sprouts from dormant buds can be expected, since holm oak is a species that shows rapid post-fire expansion by sprouts (18, 19, 20). However, natural regeneration with seed is absent (21). Kovačević (22), in his study of the maquis in Trsteno Arboretum after a fire, found that the fire did not disturb the basic floral structure of maquis either in quality or quantity. Our research confirmed the return of pubescent oak and holm oak in burned areas. Dubravac *et al.* (23) confirm these results in their research on the island of Korčula five years after a fire. The reasons for different post-fire recovery patterns

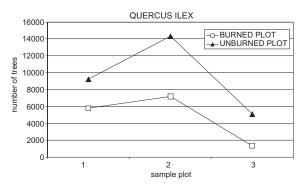


Figure 6. Number of holm oak trees in sample plots.

(Figures 3, 4) may be attributed to different microclimatic conditions. Poorer regeneration of holm oak can be explained by its occurrence on the boundary of the distribution range. At the same time, the climatic conditions are more favourable for pubescent oak, so there is higher probability of its better regeneration. However, the results should be taken with caution and should serve as guidelines for further and more comprehensive research on a large number of sample plots.

The soil-forest fire relationship can be viewed in two ways: before fire and after fire. Soil is one of the ecological factors that define the type of vegetation in an area. Soils react differently to the harmful impacts of a fire. In terms of fire damage risks, the most represented soils in the Croatian Mediterranean area can be classified into four categories. A very high risk of damage by forest fire is manifested by regosols, rendzinas on flysch and sands, rankers, and mollic leptosols on limestone blocks. A high risk of soil damage is exhibited by mollic leptosol on

Sample plot	CaCO ₃ g kg ⁻¹	pH (H ₂ O)	pH(KCl)	$\frac{P_2O_5}{mg~kg^{-1}}$	${ m K_2O} { m mg~kg^{-1}}$	$\frac{\rm Org}{\rm g} \frac{\rm C}{\rm kg}^{-1}$	$\begin{array}{c} {\rm Total} \ {\rm N} \\ {\rm g} \ {\rm kg}^{-1} \end{array}$	C:N
1P	-	6,83	5,91	66,0	339,0	35,3	2,0	18
1K	-	6,85	5,47	48,4	311,0	26,5	1,6	17
2P	-	6,48	5,72	58,3	374,4	37,2	2,4	15
2K	7	7	6,36	112,2	759,2	40,4	5,4	7
3P	29	7,31	7,12	39,6	312,0	38,6	1,8	21
3K	66	7,72	7,09	94,6	342,2	52,8	3,1	17
4P	-	6,87	5,78	62,7	530,4	39,7	2,6	15
4K	_	6,96	6,04	68,3	426,4	36,9	2,4	15
5P	17	7,5	6,62	114,4	634,4	40,0	3,3	12
5K	17	7,4	6,76	116,6	676,0	47,9	3,8	13
6P	4	7,35	6,68	80,3	540,8	62,2	4,4	14
6K	4	7,1	6,54	126,5	665,6	44,4	5,3	8
7P	21	7,42	6,79	129,8	266,2	84,2	6,6	13
7K	24	7,41	6,91	88,0	540,8	56,2	9,3	6
8P	4	7,19	6,61	66,0	322,4	61,5	5,0	12
8K	17	7,27	6,71	116,6	572,0	119,1	9,9	12

 TABLE 5

 Overview of some indicators of pedophysiographic features.

limestone, medium deep and deep rendzina on dolomite, and colluvial skeletal soils. A medium risk of soil damage is shown by lessivated soils on limestone and eutric brown soil on lake sediments. The lowest risk of soil damage is attributed to typical terra rosa, typical calcocambisol, and brown and red mollic leptosol on limestone (24).

With regard to the C:N ratio, Martinović (24) mentions that a decrease in nitrogen concentrations and an increase in hydrolysing nitrogen after a fire result in more intensive nitrogen mineralisation in burned areas and indicate stronger future leaching from the soil. This process leads to the significant narrowing of the C: N ratio in the soil.

The results of chemical analyses are shown in Table 5. The nitrogen value in several sample plots is slightly higher in burned plots than the nitrogen value in the control plot, e.g. in burned plot 1P N = 2.0 (g kg⁻¹), while in control plot 1K N = 1.6 (g kg⁻¹). According to Martinović (24), a forest fire worsens humus quality. The author points out that the humus content in burned areas decreases by 11–30% over a period of 10–13 years.

To sum up, fire affects the soil nitrogen regime by gradually decreasing the total nitrogen content in burned plots in relation to the control plot. It should be pointed out that the majority of Mediterranean countries conduct long-term research on the effects of fires on soil, vegetation and on all the changes that fires cause in an ecosystem in general. Thus Iglesias (25) confirms that surface soil acidity shows a significant increase 10 months after a fire, and that the concentration of organic carbon in burned areas is higher than in unburned ones.

We should also mention the relationship between physical and chemical soil properties in the studied sample plots regarding silvicultural forms in which a fire has occurred. Sample plot 1P in the pubescent oak coppice is taken as an example. The following results were obtained: pH (H₂O) = 6.83; pH (1M KCl) = 5.91; P₂O₅ mg/100g soil = 6.60; K₂O mg/100g soil = 33.90; N = 0.20%; humus = 6.08%; C = 3.53 %; C/N ratio = 17.65. The following results were obtained in control plot 12K: pH (H2O) = 6.85; pH (1M KCl) = 5.47; P₂O₅ mg/100g soil = 4.84; K₂O mg/100g soil = 31.10; N = 0.16%; humus = 4.45%; C = 2.65%; C/N ratio = 16.56.

In their study of the microbiological and pedological post-fire component, Arianoutson-Farggitaki and Margaris (26) found that 3–4 months after a fire the activity of microbiological decomposers was almost identical to that before the fire. They conclude that fires are not catastrophic events but common changes in Mediterranean--type ecosystems. Fire affected the soil nitrification and respiration process during the two years of the experiment. To confirm that fires act as triggers for post-fire vegetation growth, especially in Mediterranean garrigue, burned pure plots were compared with unburned cleared plots. A post-fire increase in shrub density and species expansion was found. Lloret and Vila (27) found that grasses and Kermes oak (*Quercus coccifera* L.) were slightly less represented. Research in this paper has shown that fires degrade forest soil to a certain extent, which is manifested by an interruption of ameliorative processes. Burned areas rapidly face a critical condition due to being subjected to erosion, the disappearance of or a decrease in the soil's biological activity and exposure to extreme ecological effects. For this reason, burned areas should urgently be treated with appropriate and prescribed recovery methods. Devastation and degradation should be halted, since these are karst Mediterranean ecological systems. One of the main goals is to establish a regeneration process with the principal species of climatozonal vegetation (pubescent oak and holm oak).

REFERENCES

- PRPIĆ B 1986 Odnos hrasta crnike i nekih njegovih pratilaca prema vodi i svjetlu. Glas šum pokus (pos izd) 2: 69–77
- BOND W J, KEELEY J E 2005 Fire as a global "herbivore«: the ecology and evolution of flammable ecosystems. *Trends Ecol Evol 20:* 387–394
- DUBRAVAC T, BARČIĆ D, ŠPANJOL Ž, VRBEK B, ROTH V, DEKANIĆ S 2006 Natural reforestation of Aleppo pine (*Pinus halepensis* Mill.) stands after forest fire. *For Ecol Manage* 234(supplement 1): 206–215
- 4. http://www.zadarska-zupanija.hr
- 5. MAGAŠ D 1996 Županija Zadarsko-kninska, Zadarska tiskara, Zadar.
- TRINAJSTIĆ I 1986 Fitogeografsko raščlanjenje šumske vegetacije istočnojadranskog sredozemnog područja – polazna osnovica u organizaciji gospodarenja mediteranskim šumama. Glas šum pokus (pos izd) 2: 53–67, Zagreb.
- BRAUN-BLANQUET J 1964 Pflanzensoziologie, Grundzüge der Vegetationskunde (ed. 3). Springer Verlag, Wienna.
- DIERSCHKE H 1994 Pflanzensoziologie. Grundlagen und Methoden. Verlag Eugen Ulmer, Stuttgart.
- NIKOLIĆ T (ed.) 1994 Index Florae Croaticae, Pars 1. Natura Croatica 3 (Suppl. 2)
- NIKOLIĆ T (ed.) 1997 Index Florae Croaticae, Pars 2. Natura Croatica 6 (Suppl 1)
- NIKOLIĆ T (ed.) 2000 Index Florae Croaticae, Pars 3. Natura Croatica 9 (Suppl. 1)
- ŠUMSKO-GOSPODARSKA OSNOVA 2005 Uređajni zapisnik za razdoblje 2005–2014, Zadar.
- LAVOREL S, CANADELL J, RAMBAL S, TERRADAS J 1998 Mediterranean terrestrial ecosystems from a landscape perspective. *Appl Veg Sci 9:* 67–74
- RETANA J, ESPELTA J M, HABROUK A, ORDONEZ J L, de SOLA MORALES F 2002 Regeneration patterns of three Mediterranean pines and forest changes after a large wildfire in northeastern Spain. *Ecoscience 9:* 89–97
- MARTINEZ J, VEGA-GARCIA C, CHUVIECO E 2009 Human-caused wildfire risk rating for prevention planning in Spain. *Journal of Environmental Management 90*: 1241–1252
- FARINA A 1998 Principles and methods in Landscape Ecology. Chapman and Hall Ltd, Cambridge.
- GOLDAMMER J G 2004 International cooperation in widland fire management. Unasylva 217(Vol. 55): 3–8
- DUCREY M, TOTH J 1992 Effect of cleaning and thinning on height growth and girth increment in holm oak coppices (*Quercus ilex*). Vegetatio 99–100: 365–375
- GIOVANNINI G, PERULLI D, PIUSSI P, SALBITANO F 1992 Ecology of vegetative regeneration after coppicing in macchia stands in central Italy. *Vegetatio 99 (100)*: 331–343
- ESPELTA J M, SABATE S, RETANA J 1999 Resprouting dynamics. Ecology of Mediterranean Evergreen Oak Forests. Springer Verlag, Berlin, p 61–73
- RETANA J, ESPELTA J M, GRACIA M, RIBA M 1999 Seedling Recruitment. Ecology of Mediterranean Evergreen Oak Forests. Springer Verlag, Berlin, p 89–101

- KOVAČEVIĆ M 1999 Prirodna obnova šuma i makije na požarištima u arboretumu Trstenu. Šum list 123 (3–4): 109–118
- DUBRAVAC T, VRBEK B, LALIĆ Z 2006 Sukcesija vegetacije u sastojinama alepskog bora (Pinus halepensis Mill.) nakon požara. *Rad Šumar inst (Izvanredno izdanje) 9:* 37–51
- **24.** MARTINOVIĆ J 1987 Odnos tla i šumskih požara, ED. Osnove zaštite šuma od požara, CIP, Zagreb.
- 25. IGLESIAS T, CALA V, GONZALEZ J 1997 Mineralogical and chemical modifications in soils affected by a forest fire in the Mediterranean area. *Science of The Total Environment 204 (1)*: 89–96
- ARIANOUTSON-FRAGGITAKI M, MARGARIS N S 1982 Decomposers and the Fire Cycle in a Phryganic (East Mediterranean) Ecosystem. *Microbiol Ecology 8 (New York)*: 91–88
- LLORET F, VILA M 1997 Clearing of vegetation in Mediterranean garrigue: Response after a wildfire. *For Ecol Manage* 93: 227–234